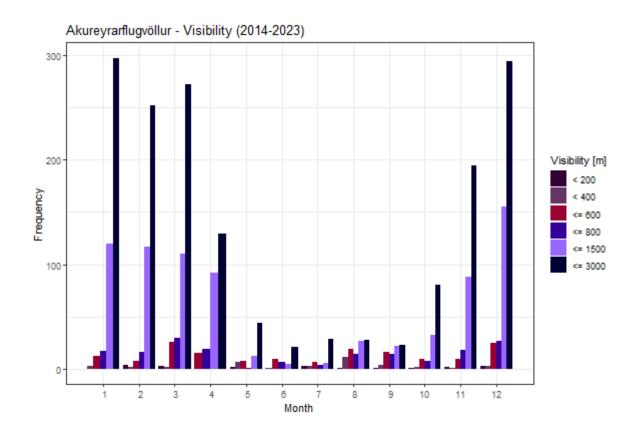
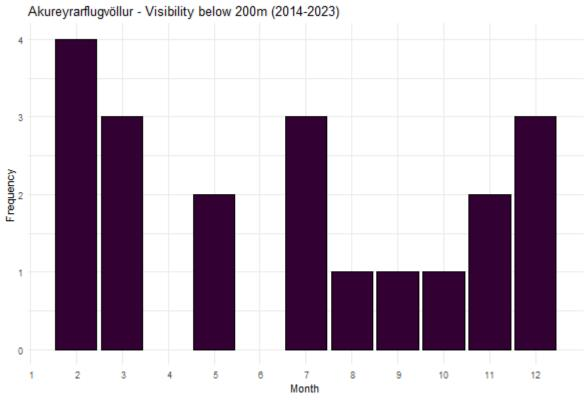
BIAR AERODROME CLIMATOLOGY

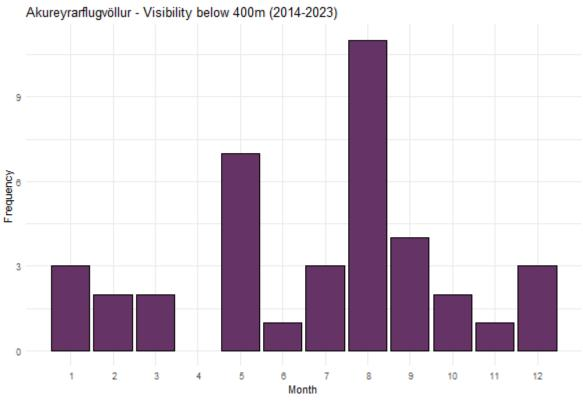
The climatology is derived from METAR observations from the airport, sent each hour, and from SPECI observations, sent at any time during significant weather changes.

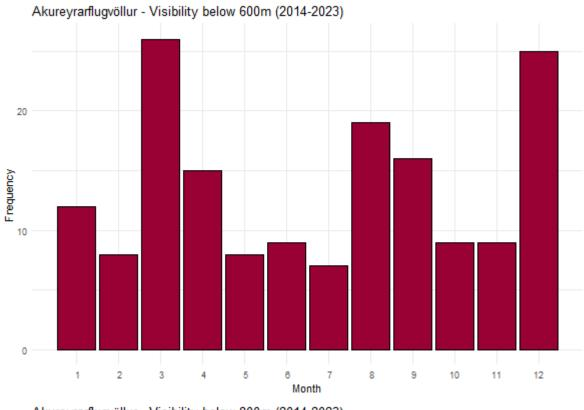
VISIBILITY

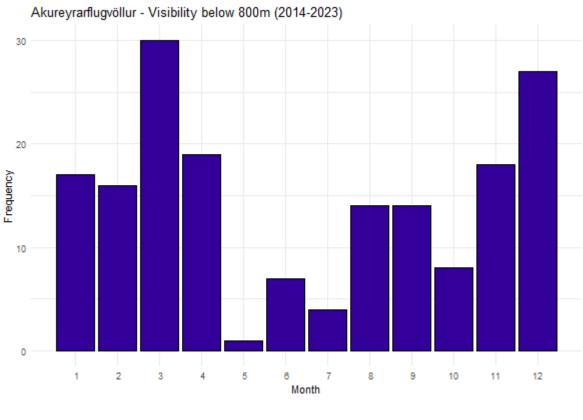
Frequency of instances when the visibility (in m) is below significant levels. Total number of records: 89481.

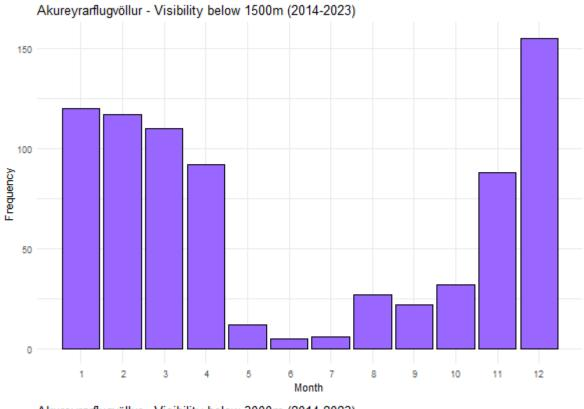


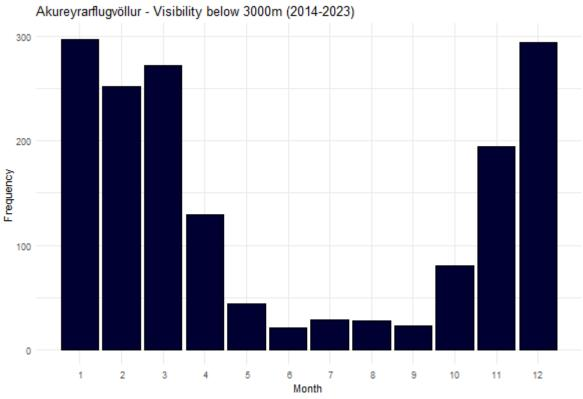






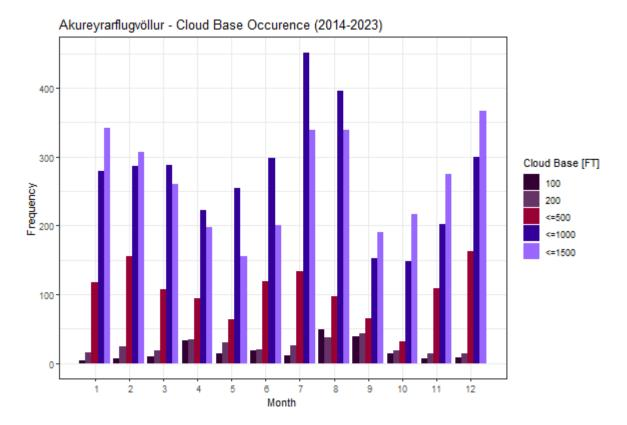


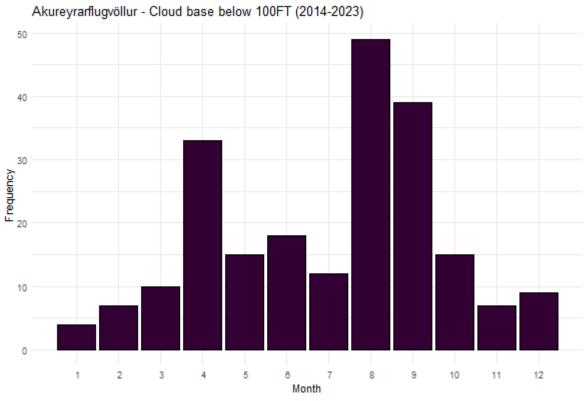


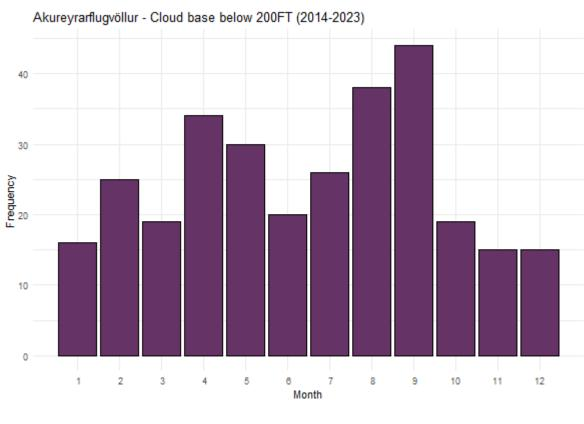


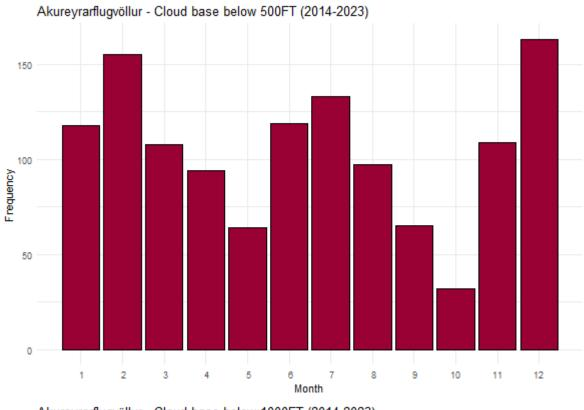
CLOUD BASE

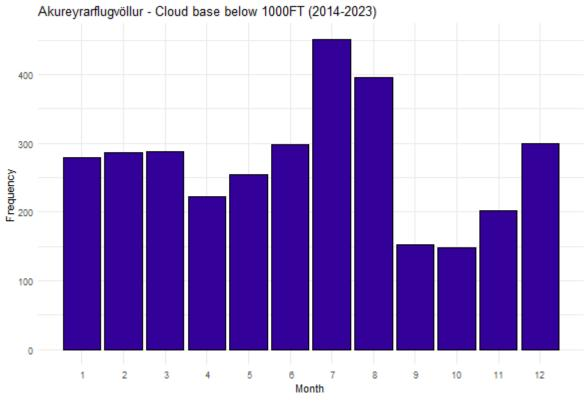
Frequency of instances when the cloud base (in ft) is below significant levels. Total number of records: 89481.

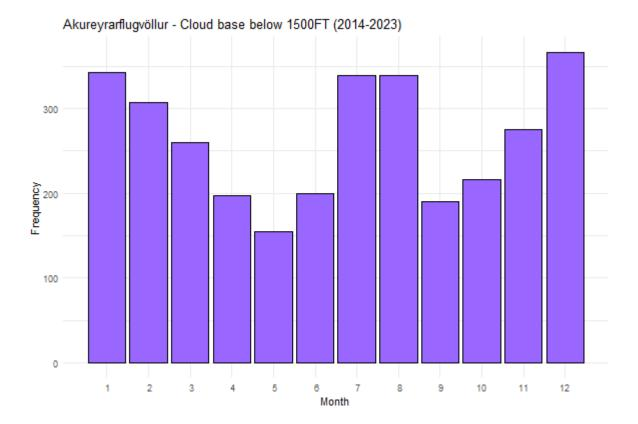




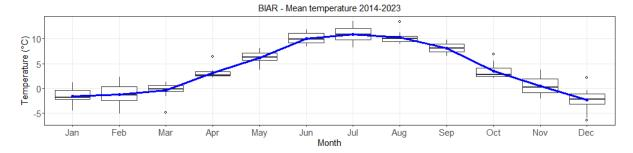








TEMPERATURE

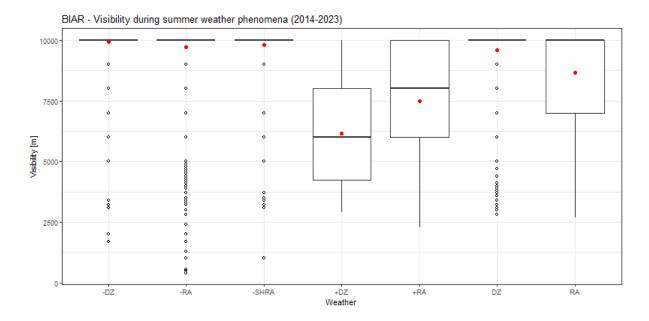


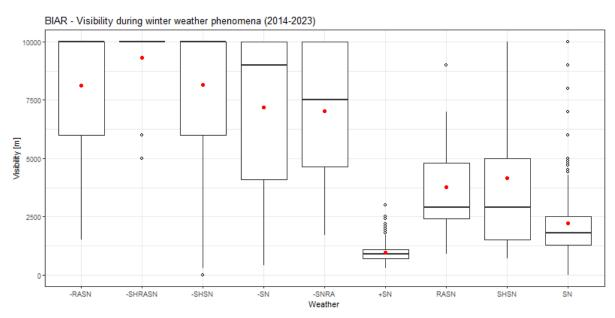
	Jan	Feb	Mar	Apr	May	Jun	Jul	Aug	Sep	Oct	Nov	Dec
Mean temperature °C	-1.5	-1.2	-0.4	3.2	6.2	10.1	10.9	10.3	8.1	3.5	0.5	-2.3
Max temperature °C	14	12	14	17	20	25	26	26	22	15	20	13
Day of max T	2019-01-09	2015-02-08	2021-03-19	2019-04-25	2023-05-31	2023-06-17	2021-07-20	2021-08-25	2017-09-01	2019-10-06	2014-11-20	2019-12-02
Min temperature °C	-24	-24	-23	-13	-6	-2	1	-3	-4	-14	-17	-23
Day of min T	2021-01-28	2019-02-03	2023-03-12	2018-04-06	2020-05-10	2021-06-15	2020-07-07	2015-08-30	2022-09-28	2019-10-27	2015-11-20	2017-12-30

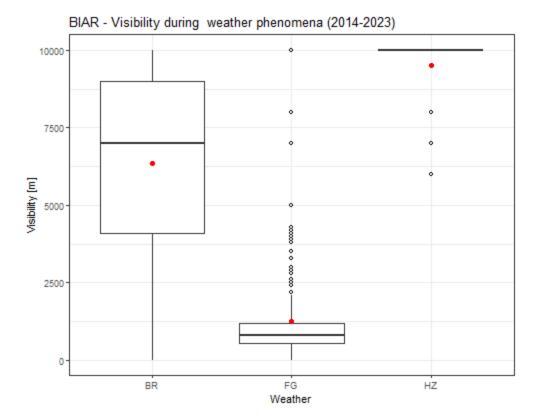
WEATHER AND VISIBILITY

Boxplot showing the visibility (in meters) associated with each type of weather. Visualized are types of weather which occurred at least 10 times during the reference period.

Total number of records of summer weather are 9980, winter weather 9617 and non-weather related phenomena 1991.

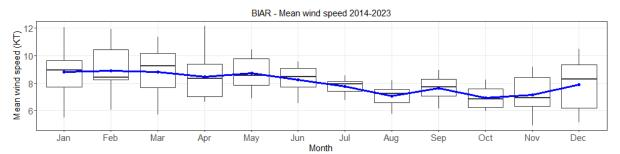






WIND

BIAR MEAN WIND SPEED

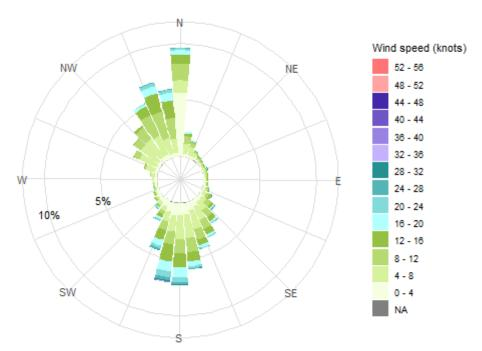


	Jan	Feb	Mar	Apr	May	Jun	Jul	Aug	Sep	Oct	Nov	Dec
Mean wind speed KT	8.8	8.9	8.8	8.5	8.7	8.3	7.8	7.1	7.6	6.9	7.2	7.9
Max wind speed KT	45.0	53.0	47.0	35.0	38.0	31.0	29.0	30.0	39.0	37.0	40.0	41.0
Day of max wind speed	2022-01-06	2017-02-24	2022-03-14	2020-04-05	2018-05-20	2015-06-08	2015-07-19	2022-08-12	2022-09-25	2023-10-10	2017-11-06	2014-12-01
Mean gust KT	31.8	33.4	31.5	29.7	28.5	27.3	25.9	26.0	29.3	29.3	29.4	31.4
Max gust KT	62.0	68.0	63.0	50.0	56.0	55.0	37.0	38.0	50.0	50.0	53.0	64.0
Day of max gust	2022-01-06	2015-02-15	2016-03-13	2019-04-16	2020-05-04	2015-06-08	2014-07-05	2014-08-31	2022-09-25	2018-10-21	2017-11-06	2014-12-01

WIND ROSE BIAR 2014-2023

BIAR

No. of observations: 98343. Calm: 5.4%

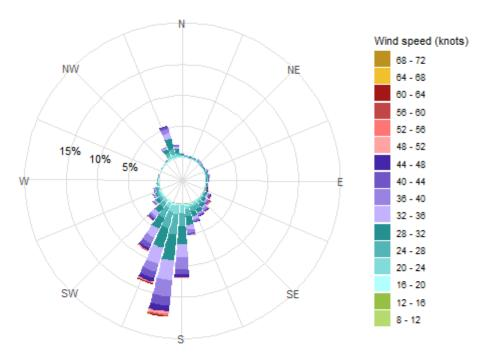


Icelandic Meteorological Office 10. maí 2024

WIND ROSE GUSTS BIAR 2014-2023

BIAR

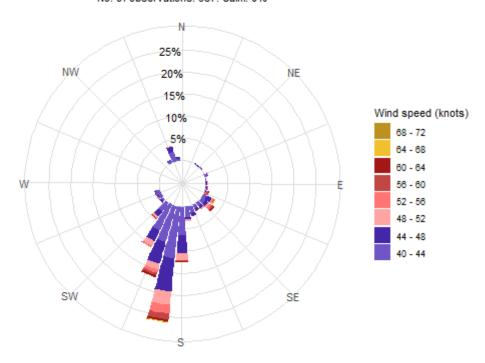
No. of observations: 5510. Calm: 0%



WIND ROSE GUSTS EXCEEDING 40 KT BIAR 2014-2023

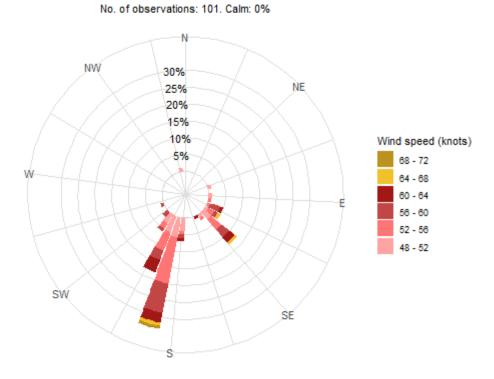
BIAR

No. of observations: 687. Calm: 0%



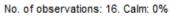
WIND ROSE GUSTS EXCEEDING 50 KT BIAR 2014-2023

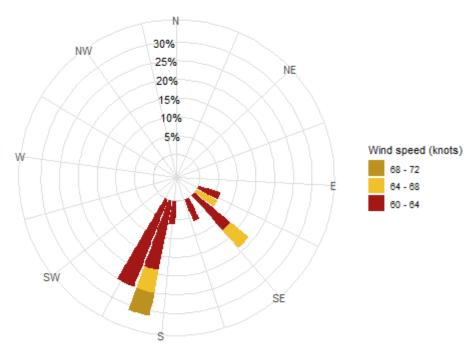
BIAR



WIND ROSE GUSTS EXCEEDING 60 KT BIAR 2014-2023

BIAR





WIND ROSE BIAR GUSTS EXCEEDING 70 KT 2014-2023

No gusts exceeding 70 KT in the dataset.